## **BENCH MARK SUMMARY**

BENCH MARK NO.: **200020** (FORMER NO.: 30964) CLASS: V1

Height above HKPD:
78.8815 m

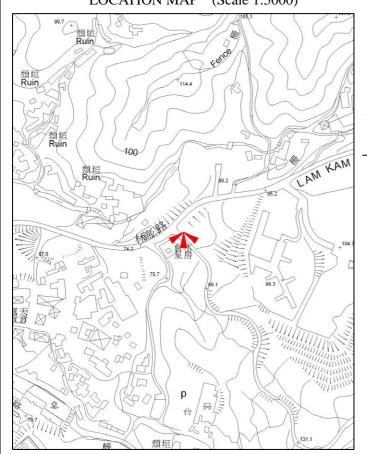
(Origin: 2013 levelling results)

 $HK\ 1980\ GRID\ COORDINATES\ (APPROX.):\ N=832\ 472\ m\ E=829\ 315\ m$ 

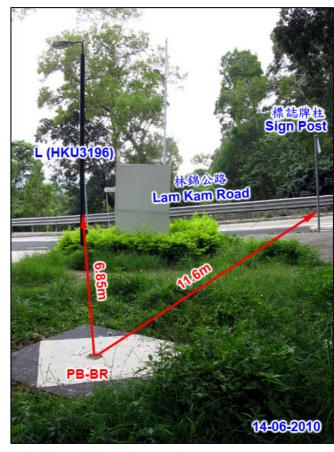
LOCALITY: LAM KAM ROAD, KAM TIN

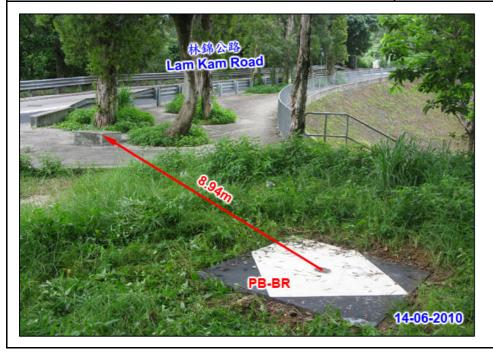
SURVEY SHEET NO.: 6-NE-15D





## STATION PHOTO





## **REMARKS**:

Type of Mark:

Picket Box-BR (PB-BR)

This is a bedrock bench mark.

All measurements shown are in horizontal distance unless otherwise specified.

Prepared by: LAU C Y Checked by: LAU Y K Approved by: KWOK K H, LS/G(NT)

Date: 31/10/2013

Geodetic Survey Section SMO, Lands Department © Copyright Reserved